

Cambridge International Examinations

Cambridge International Advanced Subsidiary and Advanced Level

GEOGRAPHY 9696/11


Paper 1 Core Geography May/June 2017

INSERT

3 hours

READ THESE INSTRUCTIONS FIRST

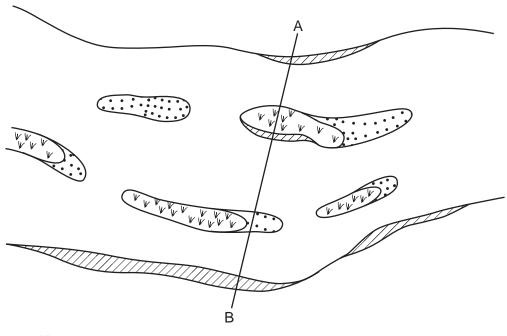
This Insert contains the Figures and the Photograph referred to in the questions.

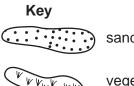


CAMBRIDGE International Examinations

Fig. 1 for Question 1

A type of river channel





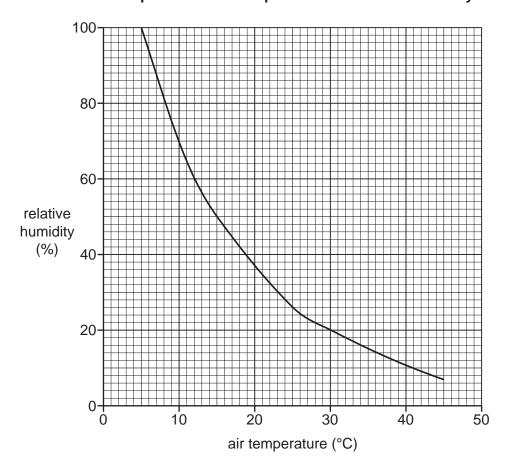
sand / gravel eyot



eroded bank

Fig. 2 for Question 2

The relationship between air temperature and relative humidity



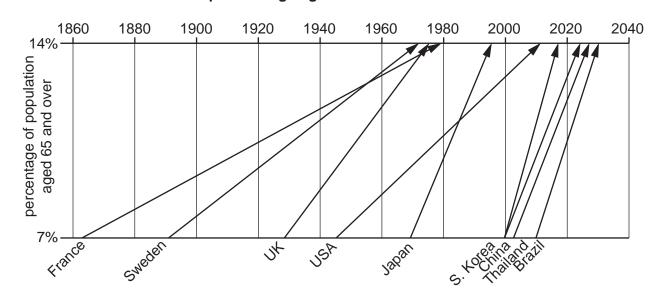
Δ

Photograph A for Question 3



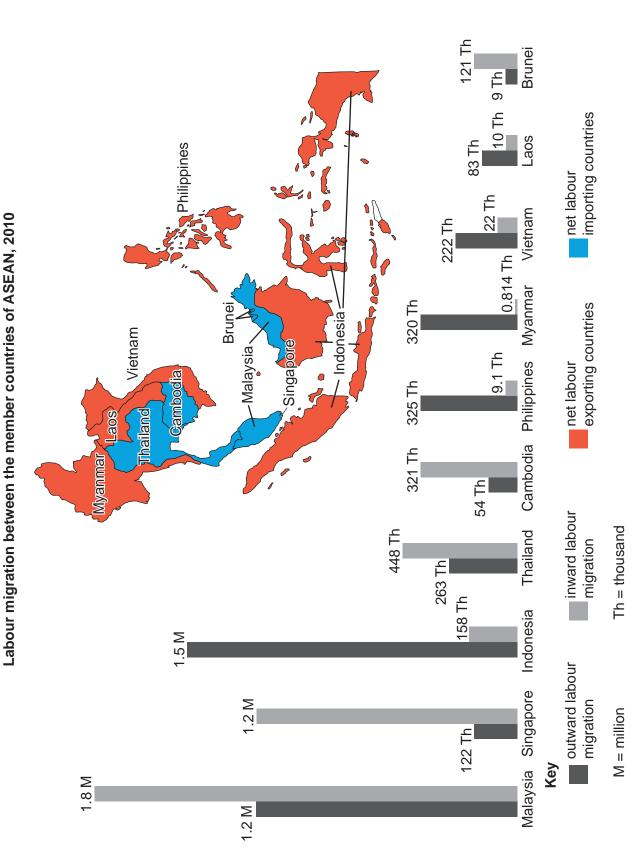
Fig. 3 for Question 4

Population ageing for selected countries



Time taken or required for percentage of population aged 65 and over to increase from 7% to 14%.

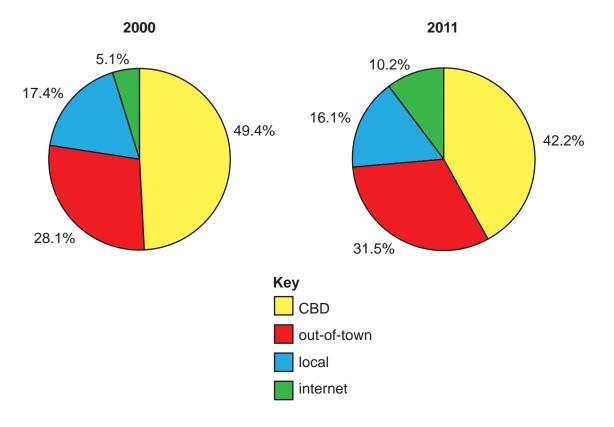
Fig. 4 for Question 5



ASEAN – Association of Southeast Asian Nations

Fig. 5 for Question 6

Sales by type of retail location in 2000 and 2011 for an MEDC



8

BLANK PAGE

Permission to reproduce items where third-party owned material protected by copyright is included has been sought and cleared where possible. Every reasonable effort has been made by the publisher (UCLES) to trace copyright holders, but if any items requiring clearance have unwittingly been included, the publisher will be pleased to make amends at the earliest possible opportunity.

To avoid the issue of disclosure of answer-related information to candidates, all copyright acknowledgements are reproduced online in the Cambridge International Examinations Copyright Acknowledgements Booklet. This is produced for each series of examinations and is freely available to download at www.cie.org.uk after the live examination series.

Cambridge International Examinations is part of the Cambridge Assessment Group. Cambridge Assessment is the brand name of University of Cambridge Local Examinations Syndicate (UCLES), which is itself a department of the University of Cambridge.